A Coupled Food Security and Refugee Movement Model for the South Sudan Conflict

Christian Vanhille Campos¹, Diana Suleimenova², and Derek Groen²

¹ Universidad Complutense de Madrid and Université Paris Diderot.
² Dept. of Computer Science, Brunel University London, London, United Kingdom Derek.Groen@brunel.ac.uk

Abstract. We investigate, through data sets correlation analysis, how relevant to the simulation of refugee dynamics the food situation is. Armed conflicts often imply difficult food access conditions for the population, which can have a great impact on the behaviour of the refugees, as is the case in South Sudan. To test our approach, we adopt the Flee agent-based simulation code, combining it with a data-driven food security model to enhance the rule set for determining refugee movements. We test two different approaches for South Sudan and find promising yet negative results. While our first approach to modelling refugees response to food insecurity do not improve the error of the simulation development approach, we show that this behaviour is highly non-trivial and properly understanding it could determine the development of reliable models of refugee dynamics.

Keywords: multiscale modelling, agent-based modelling, forced displacement, data-driven simulation

1 Introduction

Forced displacement has reached record levels in 2018, and so has the number of people facing severe food insecurity. As of June 2018, 68.5 million people are forcibly displaced worldwide, 25.4 million of which are refugees³. According to World Food Programme (WFP)⁴, 124 million people are currently facing crisis (IPC phase 3) food insecurity conditions or worse, which corresponds to a 15% increase with respect to last year's figures. Despite the current efforts by the global community, not enough is being done to improve the situation. Simulations could prove to be key in trying to understand what drives such crises and predict how they might evolve. This precisely is what a generalized simulation development approach (SDA) and Flee code proposed by Suleimenova et al. [1] intends to do, attempting to establish accurate and reliable models for refugee destination predictions for a variety of conflicts over different periods of time. Indeed, achieving such a feat could be determinant in helping NGOs and governments alike make better-informed decisions regarding humanitarian support for refugee crises.

In this paper, we focus on the situation in South Sudan, which was established in 2011. Important tensions and violence in South Sudan has had tremendous

³ https://www.unhcr.org/figures-at-a-glance.html

⁴ https://sway.office.com

Vanhille Campos et al.

2

consequences for the civilian where there are now 7 million people starving and 4.3 million people forcibly displaced (2.5 million of which are refugees)⁵. Given the conflict situation and the famine in South Sudan, its population is enduring and it is fair to wonder what role food security plays here in the movement of people. Several reports stress that many people are fleeing their homes due to starvation⁶. However, how the food conditions precisely relate to the conflicts remains unclear. Both NGOs and news companies report that the famine, while being strongly linked to the climate, is also heavily influenced by the war⁷. Therefore, to assess how relevant to the modelling of food security is in South Sudan, we conducted a correlation analysis to see how it relates to conflict occurrence. We conclude that while there exists a positive correlation between the two phenomena, food security conditions may still need to be accounted to construct a faithful model. In addition, we have coupled the Flee code with a data-driven food security model to create a multiscale model using a generalized SDA and enhanced the rule set that guides agents' behaviour. We compare our results to those using Flee alone and to observations by international agencies.

2 Related works

Understanding and forecasting forced displacement movements have become the main interest for international agencies and governments, thus motivating further scientific research in this field [2]. Many different techniques are gaining importance, such as machine learning [3], simulation-based approaches and agent-based modelling (ABM) [4]. In ABM, a complex system is modelled as a set of autonomous decision-making agents that behave accordingly with their environment based on a set of rules [5]. This has proven to be especially useful when modelling how individuals and their environment interact and evolve over time, as is the case in migration and forced displacement movements. This technique is thus being used extensively to model armed conflicts response [6], to predict humanitarian assistance need [7], to predict refugee routes [8] or to understand climate effects on migration [9]. However, these current models do not incorporate the effects of famine and starvation on refugee movements.

With regards to refugee arrival predictions, we rely on a generalized SDA, which is based on an ABM and is used to forecast refugee distributions across camps (see Figure 1). A full explanation of the SDA, which is beyond the scope of this short paper, is provided by Suleimenova et al. [1]. We run our simulations using a modified version of the Flee code⁸, obtaining results for the refugee distribution in camps, both without and with a model to reflect the food security aspects. We validate simulations against official UNHCR refugee registration counts. The SDA is also optimized to allow for easy adaptation to different conflicts, policy choices and assumptions, using the FabFlee automation toolkit [10].

⁵ https://www.wfp.org/Situation-Reports/South-Sudan

⁶ http://www.unhcr.org/news/briefing

⁷ http://reporting.unhcr.org/sites/default/files/UNHCR

⁸ Available at: https://github.com/djgroen/flee-release

This adaptability, however, should not become a limitation in terms of accuracy while being generalized to any given conflict.

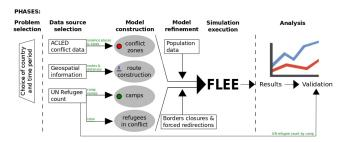


Fig. 1: Schematic representation of a generalized SDA and the Flee code (source: Suleimenova et al. [1])

3 Input data analysis

To understand the effects of the food security situation on the refugee dynamics in South Sudan, we assess its relation to the conflict. We use data sources for conflict (or battle) occurrence from ACLED⁹ and famine-like stress classifications of food insecurity indexes from the Integrated Food Security Phase Classification (IPC) project¹⁰. IPC distinguishes five different food security phases ranging from *Minimal stress* to *Famine* and classifies the population of different regions accordingly.

We look for linear correlations in time and space using two different sets of variables, namely the temporal and spatial analyses, which differ in the normalization. We normalize the fraction of the population classified as IPC phase 3 or worse¹¹ and number of conflicts by their maximum over time, as well as by their maximum for each state¹² (see Equations 1 and 2). We then create scatter plots of these variables with linear least-square fits, first for each different region $(F_{space}(X,t))$ vs $C_{space}(X,t)$ with X a fixed state of South Sudan) and second for each month of the conflict $(F_{time}(x,T))$ vs $C_{time}(x,T)$ with T a fixed month).

Considering that the variables of interest take values ranging from 0 to 1, in most cases the correlation is actually quite weak, with average values of the mean square error (MSE) above 0.05 both for the temporal and geographical analyses, and very few cases where a lower MSE than that is observed (see Table 1). Moreover, we observe an important variability in the parameters of the fits (i.e. the slope of correlations), with standard deviations of the same order as or even higher than the average values. Overall, conflict emergence cannot simply portray food security conditions in a model as not only the quality but also the

⁹ Available at: https://www.acleddata.com

¹⁰ Available at: https://www.ipcinfo.org

¹¹ This percentage is often considered to represent the population at risk, and is widely referenced as a good estimator of the food security of a certain region

¹² By defining variables in this way we guarantee that they all take values ranging from 0 to 1 and that they are coherently normalized, making it easier to compare the data sets

4 Vanhille Campos et al.

precise form of the correlations between the two data sets is highly variable, making it very difficult to express the effects of one in terms of the other.

$$F_{time}(x,t) = \frac{N_{IPC \ge 3}^{P}(x,t)}{\max_{x} [N_{IPC \ge 3}^{P}(x,t)]} \qquad C_{time}(x,t) = \frac{N^{C}(x,t)}{\max_{x} [N^{C}(x,t)]}$$
(1)

$$F_{space}(x,t) = \frac{N_{IPC \ge 3}^{P}(x,t)}{\max_{t} [N_{IPC > 3}^{P}(x,t)]} \qquad C_{space}(x,t) = \frac{N^{C}(x,t)}{\max_{t} [N^{C}(x,t)]}$$
(2)

The temporal correlations are largely consistent regarding the sign of the slope, with more than 96% of the cases having a positive relationship as compared to only 27% for spatial correlations. This result shows that famine is not local to conflict zones but is still frequently higher when more conflict events occur. This suggests that starving tactics may indeed have been implemented in this struggle, as indicated in the literature.

		Months
$MSE \le 0.05$	36.4%	11.5%
	26.9%	
	0.130	
Std. dev. of the slope	0.259	0.267

Table 1: The percentage of data sets with a *MSE* below 0.05 provides a comparative measure of the quality of the spatial and temporal correlations respectively. Such a value of the *MSE* corresponds to an error of the order of 20% for a set of variables, which is already considerably high. The average slope, its standard deviation and the percentage of data sets with same-sign (positive) correlations provide a measure of the consistency. Full results are available at DOI: https://lo.17633/rd.brunel.8053340.

4 Implementation

As we have presented so far, the food conditions appear relevant to the model, at least in South Sudan. We now present a simple tentative way to include these features in the model that will also allow for it to be extrapolated to any other conflict to which the model might be applicable. We confront the results obtained by implementing these modifications with the official UNHCR refugee counts and compare the error with the results of the original model offers [1].

Modification 1: We make movechances in other locations dependent on the IPC index of each region at every time-step using the following function: $IPC_{x,t} + 0.3(1-IPC_{x,t})$, where $IPC_{x,t}$ is the fraction of the population estimated by IPC to be in a *stress* situation in the region of the location at a given time. With this definition, we guarantee that, on average, the fraction of the population estimated to be affected by food insecurity conditions leaves such locations, in an attempt to recreate real refugee behaviour.

Modification 2: We assume that food insecurity leads to refugees departing exclusively for that reason. We do this by expanding the list of spawn locations to include both conflict locations and locations with IPC indexes greater than

0. The weighted probability of agents spawning in each location is set as follows: (a) for conflict zones, equal to the full population according to the last census. (b) for IPC locations that are not conflict zones, equal to the population times $IPC_{x,t}/100$.

5 Simulation setup

To implement these changes in the code, we use FabFlee, which is an automation tool facilitating the study of the effects of policy decisions on the refugee situation and relies on Flee for underlying simulations. FabFlee allows for easy changes in simulation settings, such as border closures, forced redirection, speed changes, etc. The basic workflow of the tool consists of (i) loading the conflict we want to work on, including locations, routes and conflicts information, (ii) performing desired changes to the simulation settings and (iii) instantiating the modified version of the conflict and run it to obtain the results. The advantage of performing multiple different simulations for the same conflict without having to manually edit every part of the code each time makes FabFlee well suited for studying the effects of food security on refugee migrations (instead of having to construct a complete simulation from scratch, just add few modifying modules). This allows ensuring that both simulations run under the same general conditions.

We also incorporate a separate submodel in the original Flee code [1], which either updates the movechances of neutral locations or modifies the spawning probabilities of refugees over time. The data-driven food security submodel updates the affected locations' parameters when a change occurs in the IPC index of their region as the simulation evolves. We include new commands in FabFlee: one to run the simulation including the food security aspects, and one to generate side-by-side comparison graphs of key metrics between both types of simulations.

6 Results

In Figure 2, we present the time evolution of the total error we obtain with the two proposed modifications together with the total error of the original Flee implementation under the same conditions for comparison. To calculate this error we use the following equation:

$$E(t) = \frac{\sum_{x \in S} (|n_{sim,x,t} - n_{data,x,t}|)}{N_{data,all}}$$
(3)

where $n_{sim,x,t}$ gives the number of refugees in camp x at time t according to the simulation and $n_{data,x,t}$ according to the UNHCR data. S is the set of all camps and therefore $N_{data,all} = \sum_{x \in S} n_{data,x,t}$.


In Figure 2a, we compare the move chance modification of Flee with the original implementation, correcting the original such that the average move chance across locations is identical in both simulations. We perform this correction because the validation error is known to be sensitive to this parameter. The error behaviour of both runs are highly similar, with the error of the modified implementation being $\approx -1.79\%$ worse on average. These observations imply that

Vanhille Campos et al.

6

our first proposed implementation of the food considerations doesn't translate to a more accurate prediction of the refugee distribution across camps in South Sudan.

In Figure 2b, we compare the error of the simulation with modified spawning behaviour with the original Flee run. Here, the movechance is identical in both runs, so no corrections are required. We observe a higher error in the modified run which lasts for 517 days, upon which it drops and reaches up to an $\approx 21.95\%$ improvement on the final day of simulation. The average improvement (fraction of decrease in the error) over time is negative ($\approx -9.49\%$), meaning that this implementation of the food considerations also does not lead to a better refugee distribution forecast in this conflict.






Fig. 2: Total error of the two modified implementations of FLEE compared to the original rule set when using (a) modified movechance calculations and (b) modified spawn location algorithm. The consistency of these results has been tested by running multiple replicas of the same simulation, obtaining very low variability.

7 Discussion

In this paper, we have explored the importance of food security for refugee movements in the current South Sudan conflict and propose a computational model based on automated SDA. Although we find that food security conditions are important in refugee dynamics in South Sudan through our data analysis, it has not yet become clear to us in what way the two phenomena exactly interrelate. We investigated two hypotheses in a very tentative fashion as a demonstrator. First, food security influences the likelihood of travelling refugees to depart and second, food insecure locations may act as a cause for refugees choosing to depart in the first place. When implemented in our coupled simulation, neither scenario leads to a lower error, but one of the hypotheses does affect a sensitive parameter in the simulation (movechance).

To understand the relation clearly more in-depth investigations are required. These include bolstering the simulations against the sensitivity of movechance (e.g., by estimating refugee departure dates in the validation set), testing a wider range of hypotheses, and to validate across a much wider range of conflicts. We expect that extensive automation and more sophisticated coupling (as discussed in [11]) will be essential in making this possible. Lastly, we need to do extensive data analysis to improve the model's accuracy. Examples include studies on

the origins of the refugees (ethnic, religious, etc.), group dynamics, other environmental conditions and average trajectories. A better understanding of these aspects should then lead to a significant improvement in the model's predictive capacities.

Acknowledgements

This work was supported by the VECMA and HiDALGO projects, which has received funding from the European Union Horizon 2020 research and innovation programme under grant agreement No 800925 and 824115.

References

- 1. Suleimenova, D., Bell, D., Groen, D.: A generalized simulation development approach for predicting refugee destinations. Scientific Reports **7:13377** (2017)
- Ahmed, Mohammed N. andBarlacchi, G., Braghin, S., Calabrese, F., Ferretti, M., Lonij, V., Nair, R., Novack, R., Paraszczak, J., Toor, A.S.: A multi-scale approach to data-driven mass migration analysis. CEUR Workshop Proceedings 1831 (2016)
- Sfyridis, A., Cheng, T., Vespe, M.: Detecting vessels carrying migrants using machine learning. In: ISPRS Annals of Photogrammetry, Remote Sensing and Spatial Information Sciences. Volume IV-4/W2. (10 2017) 53–60
- Sokolowski, J.A., Banks, C.M.: A methodology for environment and agent development to model population displacement. In: Proceedings of the 2014 Symposium on Agent Directed Simulation, Tampa, Florida, Society for Computer Simulation International (2014)
- Bonabeau, E.: Agent-based modeling: Methods and techniques for simulating human systems. Proceedings of the National Academy of Sciences 99(suppl 3) (2002) 7280–7287
- 6. Williams, N.E., O'Brien, M.L., Yao, X.: Using survey data for agent-based modeling: Design and challenges in a model of armed conflict and population change. In Grow, A., Van Bavel, J., eds.: Agent-Based Modelling in Population Studies: Concepts, Methods, and Applications. Springer International Publishing, Cham (2017) 159–184
- Crooks, A.T., Wise, S.: GIS and agent-based models for humanitarian assistance. Computers, Environment and Urban Systems 41 (2013) 100 – 111
- 8. Hébert, G.A., Perez, L., Harati, S.: An agent-based model to identify migration pathways of refugees: The case of Syria. In Perez, L., Kim, E.K., Sengupta, R., eds.: Agent-Based Models and Complexity Science in the Age of Geospatial Big Data, Cham, Springer International Publishing (2018) 45–58
- Entwisle, B., Williams, N.E., Verdery, A.M., Rindfuss, R.R., Walsh, S.J., Malanson, G.P., Mucha, P.J., Frizzelle, B.G., McDaniel, P.M., Yao, X., Heumann, B.W., Prasartkul, P., Sawangdee, Y., Jampaklay, A.: Climate shocks and migration: An agent-based modeling approach. Population and Environment 38(1) (Sep 2016) 47-71
- Suleimenova, D., Bell, D., Groen, D.: Towards an automated framework for agentbased simulation of refugee movements. In: Winter Simulation Conference (WSC), 2017, IEEE (2017) 1240–1251
- 11. Groen, D., Knap, J., Neumann, P., Suleimenova, D., Veen, L., Leiter, K.: Mastering the scales: A survey on the benefits of multiscale computing software. Phil. Trans. R. Soc. A (in press) (2018)